


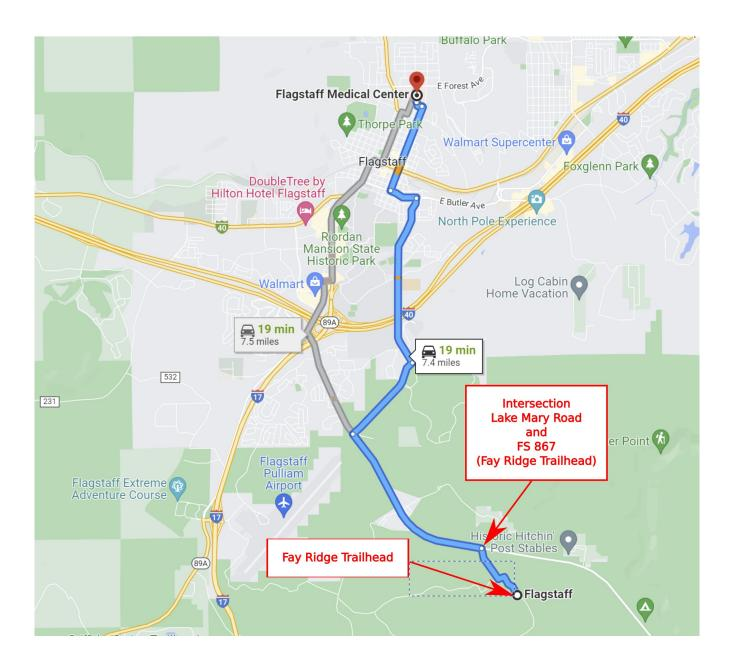
# Orienteering Event Safety Plan Fay Ridge Trailhead Coconino National Forest Flagstaff, Arizona



Event Director	Cell:	
Cell Reception	Coverage maps indicate cell phone reception is 3 to 4 bars. 911 reception is available from the event start/finish location as well as most parts of the course(s).	
Emergency Medical Service	Ambulance Police Fire Search	<b>911</b> (reception is mostly unreliable)
For Responders	<b>Event Location - Registration Table</b> The event start/finish is located 0.7 miles south of the turnoff for FS 867 off Lake Mary Road. The turnoff is marked by a sign for "Fay Ridge Trailhead", 3.2 miles southeast of I-17 exit 339. After turning south onto FS 867, continue 0.7 miles to the Fay Ridge Trailhead.	
Event Location (UTM)	442451E, 3888120N, 12N	
Event Location (Lat/Long)	35.152681, -111.582556 35°09'09.65"N 111°34'57.20"W	
Event Location (Directions)	<ul> <li>From I-17 Exit 339:</li> <li>Travel east/southeast on Lake Mary Road for 3.2 miles to Forest Service Road 867. The turnoff is marked with a sign "Fay Ridge Trailhead".</li> <li>Turn south onto FS 867, then continue 0.7 miles to the Fay Ridge Trailhead. The event start/finish is located at the trailhead.</li> </ul>	
Contacts		
Local Emergency Room Hospital	Flagstaff Medical Center (928) 779-3366 1200 N Beaver Street, Flagstaff, AZ 86001	Approximately 7.4 miles <b>Directions: see Attachment 1 and 2</b>
Park Ranger	Coconino National Forest Supervisor's Office (928) 527-3600 - non emergency 1824 S. Thompson Street, Flagstaff, AZ 86001	
Sheriff Department	Coconino County Sheriff's Department (928) 774-4523 – non emergency 911 E Sawmill Rd, Flagstaff, AZ 86001	Approximately 5.8 miles <b>Directions: see Attachment 3 and 4</b>
Fire Department	Apache Junction Fire District Station 261, (480) 982-4440 1135 W Superstition Blvd, Apache Junction, AZ	

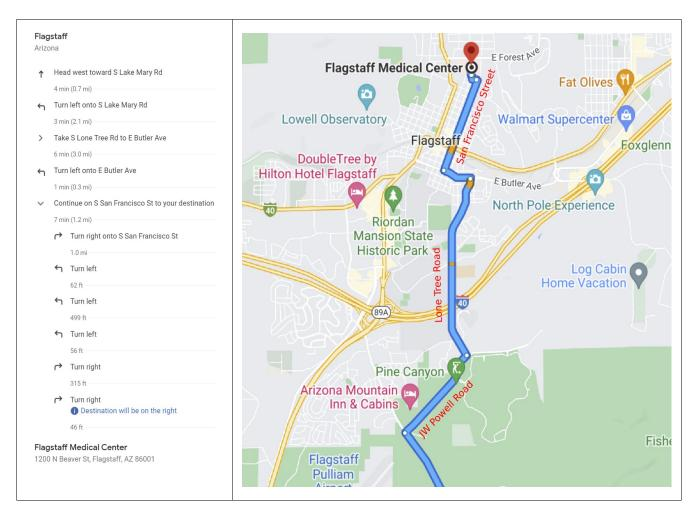


## Attachment 1 Map to Local Emergency Hospital - Overview Map



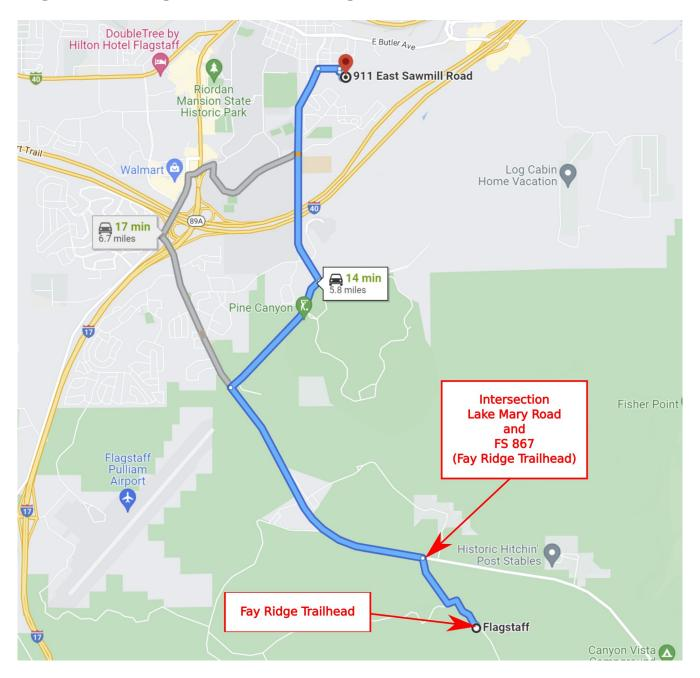


#### Attachment 2 Map to Local Emergency Hospital - City Streets Map & Text Instructions





### Attachment 3 Map to Sheriff's Department - Overview Map





## Attachment 4 Map to Sheriff's Department - City Streets Map & Text Directions

